PROOF COVER SHEET

Author(s):	Knut Bjørn Stokke and Jan Vidar Haukeland
Article title:	Balancing tourism development and nature protection across national park borders – a case study of a coastal protected area in Norway
Article no:	1388772
Enclosures:	 Query sheet Article proofs

Dear Author,

1. Please check these proofs carefully. It is the responsibility of the corresponding author to check these and approve or amend them. A second proof is not normally provided. Taylor & Francis cannot be held responsible for uncorrected errors, even if introduced during the production process. Once your corrections have been added to the article, it will be considered ready for publication.

Please limit changes at this stage to the correction of errors. You should not make trivial changes, improve prose style, add new material, or delete existing material at this stage. You may be charged if your corrections are excessive (we would not expect corrections to exceed 30 changes).

For detailed guidance on how to check your proofs, please paste this address into a new browser window: http://journalauthors.tandf.co.uk/production/checkingproofs.asp

Your PDF proof file has been enabled so that you can comment on the proof directly using Adobe Acrobat. If you wish to do this, please save the file to your hard disk first. For further information on marking corrections using Acrobat, please paste this address into a new browser window: http://journalauthors.tandf.co.uk/production/acrobat.asp

2. Please review the table of contributors below and confirm that the first and last names are structured correctly and that the authors are listed in the correct order of contribution. This check is to ensure that your name will appear correctly online and when the article is indexed.

Sequence	Prefix	Given name(s)	Surname	Suffix
1		Knut Bjørn	Stokke	
2		Jan Vidar	Haukeland	

Queries are marked in the margins of the proofs, and you can also click the hyperlinks below. Content changes made during copy-editing are shown as tracked changes. Inserted text is in red font and revisions have a blue indicator_A. Changes can also be viewed using the list comments function. To correct the proofs, you should insert or delete text following the instructions below, but **do not add comments to the existing tracked changes**.

AUTHOR QUERIES

General points:

- 1. **Permissions**: You have warranted that you have secured the necessary written permission from the appropriate copyright owner for the reproduction of any text, illustration, or other material in your article. Please see http://journalauthors.tandf.co.uk/permissions/usingThirdPartyMaterial.asp.
- 2. **Third-party content**: If there is third-party content in your article, please check that the rightsholder details for re-use are shown correctly.
- 3. Affiliation: The corresponding author is responsible for ensuring that address and email details are correct for all the co-authors. Affiliations given in the article should be the affiliation at the time the research was conducted. Please see http://journalauthors.tandf.co.uk/ preparation/writing.asp.
- 4. **Funding**: Was your research for this article funded by a funding agency? If so, please insert 'This work was supported by <insert the name of the funding agency in full>', followed by the grant number in square brackets '[grant number xxxx]'.
- 5. Supplemental data and underlying research materials: Do you wish to include the location of the underlying research materials (e.g. data, samples or models) for your article? If so, please insert this sentence before the reference section: 'The underlying research materials for this article can be accessed at <full link>/ description of location [author to complete]'. If your article includes supplemental data, the link will also be provided in this paragraph. See <http://journalauthors.tandf.co.uk/preparation/multimedia.asp> for further explanation of supplemental data and underlying research materials.
- 6. The **CrossRef database** (www.crossref.org/) has been used to validate the references. Resulting changes are tracked in red font.
- **Q1.** AU: Please provide department for reference "b" and also check the affiliation as set for correctness.
- **Q2.** AU: The reference 'Skeie 2011' is cited in the text but is not listed in the references list. Please either delete the in-text citation or provide full reference details following journal style.
- **Q3.** AU: The reference 'Mose et al. (2007)' is cited in the text but is not listed in the references list. Please either delete the in-text citation or provide full reference details following journal style.
- **Q4.** AU: Please check the date format
- **Q5.** AU: The disclosure statement has been inserted. Please correct if this is inaccurate.
- **Q6.** AU: Please check the funding section as set for correctness and also provide the grant numbers.

- **Q7.** AU: The CrossRef database (www.crossref.org/) has been used to validate the references. Mismatches between the original manuscript and CrossRef are tracked in red font. Please provide a revision if the change is incorrect.
- **Q8.** AU: Please provide missing page numbers for the "Balmford et al., 2015" references list entry.
- **Q9.** AU: As per journal style, "et al." is not used in the references list. Please provide the relevant author names in order to complete the reference "Berkes, F., D. Armitage, and N. Doubleday. 2007".
- **Q10.** AU: Please provide the missing month and date for reference "Graham, J., B. Amos, and T. Plumtre. 2003".
- **Q11.** AU: The reference "Haukeland, Fossgård, Daugstad, Stokke, Vistad 2014" is listed in the references list but is not cited in the text. Please either cite the reference or remove it from the references list. And also provide the missing month and date for the reference.
- **Q12.** AU: Please provide missing page numbers for the "Hovik and Hongslo, 2016" references list entry.
- Q13. AU: Please check the reference "Hvaler municipality. 2011" as set for correctness.
- **Q14.** AU: Please provide the missing necessary details to complete the reference "Lindberg, K. 2001".
- **Q15.** AU: Please provide the missing necessary details to complete the reference "Lundberg et al. 2013".
- Q16. AU: Please check reference "NHD. 2012" as set for correctness.
- **Q17.** AU: Please provide missing city/state for the "Schmitter, 2002" references list entry.
- **Q18.** AU: The reference Skeie 2012 is listed in the references list but is not cited in the text. Please either cite the reference or remove it from the references list.
- Q19. AU: Please provide missing publisher for the "Yin, 2003" references list entry.

How to make corrections to your proofs using Adobe Acrobat/Reader

Taylor & Francis offers you a choice of options to help you make corrections to your proofs. Your PDF proof file has been enabled so that you can edit the proof directly using Adobe Acrobat/Reader. This is the simplest and best way for you to ensure that your corrections will be incorporated. If you wish to do this, please follow these instructions:

1. Save the file to your hard disk.

2. Check which version of Adobe Acrobat/Reader you have on your computer. You can do this by clicking on the "Help" tab, and then "About".

If Adobe Reader is not installed, you can get the latest version free from http://get.adobe.com/ reader/.

3. If you have Adobe Acrobat/Reader 10 or a later version, click on the "Comment" link at the righthand side to view the Comments pane.

4. You can then select any text and mark it up for deletion or replacement, or insert new text as needed. Please note that these will clearly be displayed in the Comments pane and secondary annotation is not needed to draw attention to your corrections. If you need to include new sections of text, it is also possible to add a comment to the proofs. To do this, use the Sticky Note tool in the task bar. Please also see our FAQs here: http://journalauthors.tandf.co.uk/production/index.asp.

5. Make sure that you save the file when you close the document before uploading it to CATS using the "Upload File" button on the online correction form. If you have more than one file, please zip them together and then upload the zip file.

If you prefer, you can make your corrections using the CATS online correction form.

Troubleshooting

Acrobat help: http://helpx.adobe.com/acrobat.html Reader help: http://helpx.adobe.com/reader.html

Please note that full user guides for earlier versions of these programs are available from the Adobe Help pages by clicking on the link "Previous versions" under the "Help and tutorials" heading from the relevant link above. Commenting functionality is available from Adobe Reader 8.0 onwards and from Adobe Acrobat 7.0 onwards.

Firefox users: Firefox's inbuilt PDF Viewer is set to the default; please see the following for instructions on how to use this and download the PDF to your hard drive: http://support.mozilla.org/en-US/kb/view-pdf-files-firefox-without-downloading-them#w_using-a-pdf-reader-plugin Journal of Environmental Planning and Management, 2017 Vol. 0, No. 0, 1–15, https://doi.org/10.1080/09640568.2017.1388772 Routledge Taylor & Francis Group

Check for updates

Balancing tourism development and nature protection across national park borders – a case study of a coastal protected area in Norway

Knut Bjørn Stokke^a* and Jan Vidar Haukeland^{b,c}

^aDepartment of Urban and Regional Planning, Faculty of Landscape and Society, Norges miljo- og biovitenskapelige universitet, As, Norway; ^bTransportokonomisk institutt, Oslo, Norway; ^cFaculty of Environmental Sciences and Natural Resource Management, Norges miljo- og biovitenskapelige universitet, As, Norway

(Received 18 January 2017; final version received 11 September 2017)

In this article, we illustrate how the various responsible management actors have solved coordination challenges in order to balance nature protection and tourism development within and outside a coastal national park in Norway. While the intermunicipal board is responsible for land use decisions within the park, the municipalities fulfill this role in adjacent areas. This division of responsibility implies coordination challenges due to two different institutional systems of land use planning. Applying theory about local networks and social learning, we highlight how the responsible actors coordinate in order to strike a balance between protection and tourism development. We have identified two key individuals who have served as bridge builders, the head of the National Park Center and the National Park manager. These actors have contributed to interactive learning, coordinated protection interests and encouraged tourism development within and outside the National Park border.

Keywords: coastal national park management; municipal planning; coordination; tourism; Norway

1. Introduction

National parks and other protected areas are popular tourism destinations with increasing visitation interest (Balmford *et al.* 2015; Puhakka and Saarinen 2013). However, most of the infrastructure development projects related to tourism activities in protected areas take place in areas adjacent to national park borders (Eagles and McCool 2001). This situation implies an obvious challenge in consistently coordinating management of the areas inside and outside of the protective border because of different institutional systems of land use planning. In addition, the relationship between land use planning for non-protected areas and environmental protection provisions remains conflict-ridden and dominated by two contrasting paradigms (Lundmark and Stjernström 2009; Kleven and Emmelin 1999). On one side, the planning paradigm aims to change land use and the environment by striking a balance between different interests within a political rationality. On the other side, administrative rationality involves bureaucratic control based on scientific knowledge regarding environmental protection. This paradigm is particularly apparent in Norway, where protected areas are more or less wilderness areas excluding permanent settlements inside the protected boundaries.

Q1

20

35

40

30

*Corresponding author. Email: knut.bjorn.stokke@nmbu.no

K. B. Stokke and J. V. Haukeland

In several countries, nature conservation policies are moving in new directions, with protected areas increasingly being viewed in a wider regional context (Mose 2007; Hammer *et al.* 2012), for instance, as tools for tourism development (Puhakka and Saarinen 2013). Hammer *et al.* (2016, 19) emphasize that the majority of European parks "are no longer nature reserves but have the character of living or working landscapes." To a certain extent, Norwegian protection policy has been undergoing similar changes in recent years (Haukeland, Grue, and Veisten 2010). Since 2010, responsibility for managing a number of national parks and other large protected areas has been delegated from the county governor (the state representative in the Norwegian counties) to inter-municipal boards. These boards consist of local politicians from the concerned municipalities, primarily local mayors and county politicians. A locally based national park manager, appointed by the county governor, acts as secretary to the board. Within this context, there is increasing awareness of the great value of protected areas for the tourism industry (NHD 2012).

In recent years, several new national parks and other large protected areas have been established in Norway, resulting in approximately 17% of the country's mainland coming under protected status, particularly inland and mountainous areas (Statistics Norway 2012). Interestingly, there exists an ongoing trend of national parks being established along the coast with larger population concentrations nearby and quite intensive user pressure from tourism and other interests. This trend poses new challenges for management and planning, not only within the borders of the protected areas, but also in the adjacent areas.

The aim of this paper is to highlight coordination challenges in balancing tourism development and nature protection inside and outside a coastal national park. More precisely, we examine the management strategies inside and outside the boundaries of *Ytre Hvaler National Park* in the southeastern part of the *Oslo Fjord area* in Norway (Figure 1). This analysis particularly focuses on how the value of protecting nature is balanced with the significance of tourism development. In the light of the aforementioned trends, the article highlights how the inter-municipal board for *Ytre Hvaler National Park* and *Hvaler municipality* (the authority responsible for land use planning, Table 1) have succeeded in coordinating nature protection and tourism development within and outside the boundaries of the Park.

2. Theoretical review: decentralization, local networks and learning as tools for coordination

Conflicts regarding traditional national top-down conservation policy have fallen primarily into two categories. The first one relates to human use versus conservation, and the second involves questions of who should have decision-making power over the areas, the local community or the national state, a question linked to center-periphery conflict (Illsley and Richardson 2004; Overvåg, Skjeggedal, and Sandstøm 2016; Lundmark and Stjernström 2009). The introduction of inter-municipal boards in Norway aims to decentralize responsibility for nature conservation management as a tool for reducing conflicts (Lundberg *et al.* 2013; Falleth and Hovik 2009; Hovik and Hongslo 2016). The local management model may also facilitate coordination with the municipalities' land use planning adjacent to protected areas, because local politicians serving on national park boards also have a responsibility for land use planning. However, such coordination relies on several factors. First, it depends on whether the board retains an actual maneuvering space. The board is expected to comply with the regulations set down by the national government's nature protection agencies, so a key question emerges: how

2

50

45

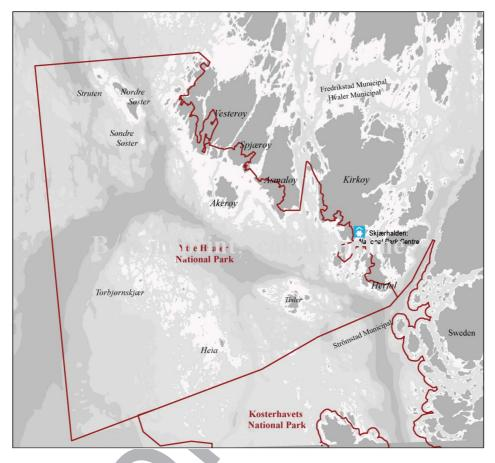
40

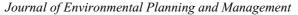
55

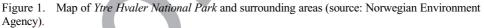












much leeway do regulations actually provide when it comes to tourism development? Because the county governor appoints the national park manager acting as secretary for the board, there may be a conflict of interest. In essence, this individual is supposed to have legitimacy locally within the board as well as with the county governor.

90

Table 1. The main management actors for Ytre Hvaler National Park and the adjacent land areas.

		e			,
		Legal basis	Responsible for land use plans and decisions	Preparing plans and land use decisions	Approving plans
X	Ytre Hvaler National Park	Nature Diversity Act	The National Park board (consists of politicians from the municipal councils and the County Council)	The National Park manager	National Government
	Adjacent land areas	Planning and Building Act	The municipal councils	The municipal planners	The municipal councils

90

95

K. B. Stokke and J. V. Haukeland

Second, success in coordinated management may depend on close contact and cooperation between the different responsible actors and other stakeholders (Rydin and Falleth 2006; McCool 2009). Internationally, co-management has been launched as a tool for achieving wider social participation and improving conflict resolution when managing protected areas (Zachrisson 2009; Plummer and Fennell 2009). Comanagement can be understood as a model in which the state cooperates and shares power with other participants, both public and private, who have interests in the area (Zachrisson 2009; McCool 2009) suggests that partnership is an important instrument for gaining a legitimate balance between tourism and protection. Such partnerships seek to allow all relevant participants to contribute with knowledge and resources, to create less conflict, and to gain a greater mutual understanding of each other's views and social interests. Norway has chosen a decentralized national park management model, where municipalities with local politicians play a major role, but where the private sector and local interest groups have not been given greater power, in line with the principle of comanagement. These interests are supposed to be involved through reference groups and other forums of participation; however, research indicates that they have limited actual influence (Hovik and Hongslo 2016).

Regardless of the formal organization model, networking and cooperation can be seen as necessary preconditions for legitimate and coordinated decisions about the use and protection of land and natural resources (Rydin and Falleth 2006; McCool 2009; Graham, Amos, and Plumtre 2003). Researchers have analyzed the preconditions for coordinated action and overcoming institutional fragmentation using the theory of bridging networks (Rydin and Falleth 2006). This theory asserts that participants with different knowledge and values can achieve more by working together than by operating on their own. Such networks are also regarded as more innovative than bonding networks where the members are more similar in terms of social backgrounds, interests and value orientations. This innovative quality results from the fact that bridging networks (Granovetter 1973; Rydin and Falleth 2006). However, proper bridging network functioning requires the existence of some kind of common arena, a certain interdependence between the various participants (Schmitter 2002), and the attendance of key individuals who serve as a link between participants with little in common (Rydin and Falleth 2006).

Zachrisson (2009) applied the theory of learning and collaboration in her study of the management of the Laponia World Heritage Area in Sweden. Referring to Daniels and Walker (2001), she distinguishes between 'first-loop,' 'second-loop,' and 'third-loop' learning. These terms are also related to the literature on adaptive co-management (Berkes, Armitage, and Doubleday 2007; Armitage, Marschke, and Plummer 2008). 'First-loop' learning involves only incremental changes in the management practice, whereas 'second-loop' implies that the participants gain a greater understanding of other people's opinions, values, and perspectives. 'Third-loop' learning is related to a change in value systems, which is essential in enabling the different participants to achieve consensus on a shared vision or strategy. This type of interactive learning requires close and continuous cooperation and networking among the involved participants. Interactive learning has much in common with network theory, where the importance of having a shared knowledge base is emphasized in order to achieve collective action (Rydin and Falleth 2006).

In light of these theoretical considerations, this article will illustrate how the responsible management actors have, so far, managed to solve the coordination challenges related to conservation and tourism development within and outside the

124

boundaries of *Ytre Hvaler National Park* in Norway. Furthermore, we will identify key conditions and barriers in balancing the two interests. In particular, we will consider the role of local networks, key individuals acting as bridge builders and interactive learning. Further, we will illuminate the extent to which the local management model has led to the integration of tourism development and conservation in *Ytre Hvaler National Park*. We will also discuss coordination with *Hvaler municipality* and its responsibility for land use planning in the areas outside the nature protection border.

3. Ytre Hvaler National Park, Hvaler municipality and the tourism industry

3.1. Ytre Hvaler National Park

Ytre Hvaler National Park was created in 2009 in accordance with the Nature Diversity Act (NDA). The protected area consists mainly of marine areas, amounting to 354 km². The protected land covers only 14 km², limited to the shoreline (Figure 1). Most of the land areas along the coastline thus are regulated by municipal plans according to the Planning and Building Act (PBA); as a result, there exists a strong necessity to coordinate tourism development and nature conservation across the protected area's borders. The National Park lies mainly in the municipality of *Hvaler*, but a small portion rests in the neighboring municipality of *Fredrikstad* (Figure 1). In this article, we focus only on the municipality of *Hvaler*.

The land areas and the archipelago have only a small number of buildings and no major technical installations; as such, they are relatively free of interference compared to other coastal areas in the region that host scores of second homes (cabins) and marinas. This rather untouched area results from the *Oslofjord* Recreation Council's (*Oslofjordens friluftsråd*) longstanding efforts to safeguard the *Hvaler* archipelago for outdoor recreation activities through private property acquisitions and easement agreements. This work has created an important foundation for the establishment of the National Park.

Ytre Hvaler National Park was established simultaneously with *Kosterhavet National Park* on the Swedish side of the national border, and the two parks constitute a larger contiguous sea and archipelago area. The two parks celebrated with a joint opening ceremony on 9 September 2009. From 2008 to 2012, a joint Interreg project was also established, entitled, 'Our Common Heritage,' The collaboration consisted of four subprojects, one of which focused on sustainable tourism, and another dealing with joint management, particularly of marine areas. Developing the two national parks into sustainable tourism destinations has been an important objective. Meeting this goal has involved the creation of courses with local tourism organizations as the target audience.

Hvaler and *Fredrikstad* municipalities have two political representatives each on the inter-municipal board, and the mayor of *Hvaler* serves as the chair. The Østfold County Council also has a political representative on the board (see Table 1). The National Park manager is appointed by the county governor of Østfold, but is located locally at *Skjærhalden* in *Hvaler* (see Figure 1). *Skjærhalden* is the municipality's main center, where the municipal hall is also located. A National Park Center has been established in central *Skjærhalden*, and the head of the Center also holds a part-time position as the head of business affairs at *Hvaler* municipality; hence, there is little physical distance between the key individuals who have operational and administrative responsibility for the Park and the municipality members responsible for the adjacent areas (Table 1).

In order to secure broader participation in the management of national parks, a reference group was established with different local and regional stakeholders in 2015.

150

140

145

155





185

190

200

205

Q2

K. B. Stokke and J. V. Haukeland

Though it would also be appropriate to form an administrative forum (*administrativt kontaktutvalg*) between the national park board and the municipalities in order to achieve better coordination, this forum has not been established formally for *Ytre Hvaler National Park*.

3.2. Hvaler municipality and tourism

In the summer season, recreational boating is popular within and outside the National Park borders. The area is used intensively for many purposes, and new forms of outdoor recreation and nature-based tourism activities are on the rise, such as kiting, diving, and kayaking. *Hvaler*'s coastal zone is of great value to outdoor recreation in local, regional, and national contexts, as 1.5 million people can reach these areas within approximately two hours by driving (Skeie 2011).

Hvaler has a large number of second homes (in total 4,650), most of which are privately owned and located along the coast. In comparison, there are about 2000 private houses in the municipality, and around 4200 permanent dwellers (Hvaler Municipality 2011). The population thus multiplies by several times during the summer months when the cabins are in use, and these second homes constitute the dominant form of tourist accommodation in the municipality.

There are 55 private cabins located within the National Park borders, and during the conservation process, management exerted a great deal of effort clarifying protection regulations concerning upgrades to existing second homes and motor traffic licenses. Many also visit *Hvaler* and the National Park by boat, and during the summer, there is a buzz of large and small recreational boats in the archipelago. Many also come on day trips by car, and parking spaces have become scarce due to the number of people who also drive to their summer cabins. However, there is no systematic knowledge about the number of visitors to the Park or their characteristics.

4. Methodological approach

In order to illuminate the research aims, we use a multiple case study approach described by Yin (2003). We have conducted six qualitative in-depth interviews with five key individuals holding the main management responsibility for Ytre Hvaler National Park and municipal land use planning in the adjacent areas. More specifically, the following were interviewed: The National Park manager, the chair of the National Park Board (who is also the mayor of *Hvaler* municipality), the chair of the National Park Center (who also happens to be the head of business affairs in *Hvaler* municipality), a representative of the county governor's environmental protection department, and the head of the planning department of Hvaler municipality. Protected areas in Norway are poorly staffed compared to similar countries (Lindberg 2001), as are the planning agencies in many of Norway's small municipalities. This tiny workforce is reflected in our case study, where our five informants take on the entire responsibility for the National Park's management and land use planning on the municipal level in Hvaler. Two of our key informants possess more than one formal role, and they are therefore interviewed both as representatives for the management of the National Park and as accountable individuals in Hvaler municipality. Despite the relatively small number of respondents, we have achieved a satisfying analytical representation (Yin 2003).

The interviews were conducted in December 2012 and January 2013. Each interview lasting between one and two hours. We then performed a follow-up interview with the





National Park manager in October 2016. The follow-up interview sought to gain updated information about the situation in the area. A semi-structured interview guide was used in all interviews. The study's research problems were framed into specific questions while leaving space for other aspects to emerge (Kvale 2006). All interviews were audiotaped and transcribed. Most of the questions in the interview guide were posed to all of our informants, but some were adjusted due to the participant's specific field of responsibility. All of the interviews focused on how tourism and nature protection have been balanced both within and outside the protected border. We also sought information about experiences with the inter-municipal board and cooperation and coordination between the board and *Hvaler* municipality, which is responsible for land use planning.

In addition, we reviewed key documents related to both the administrative system of the National Park and the PBA, including the management plan draft for *Ytre Hvaler National Park*, conservation regulations, reports and minutes from relevant board meetings, and municipal plans for *Hvaler*. We also considered news coverage about the National Park in the local press.

5. Empirical results

5.1. Local management of Ytre Hvaler National Park

The board has considered a number of applications for exemptions to national park regulations regarding a wide range of issues, such as additions to existing second homes, pier construction requests, and motor transport uses. A key point in the interviews is that great emphasis has so far been placed on dealing properly with single case procedures, and the board has spent a great deal of time on coming to informed decisions and on achieving consensus. The participants pointed out that the National Park manager plays an important role in preparing the case prior to the board meetings. The interviews revealed that the politicians in the board have great confidence in the manager even though she is formally employed by the county governor. This confidence results from both her strong professional integrity and the fact that she originates from and lives locally in *Hvaler*. The National Park manager expressed that she does not feel tied-up by the county governor's service instructions, and she commented that she has the flexibility to maneuver within the scope of conservation objectives. Her local position also provides opportunities for close communication with other local actors, a fact that she expressed in the following way:

I am not only representing the county governor; I also feel local. And maybe this leads to a better dialogue, a better contact than if I had been positioned in Moss (the town where the county governor is located) and been regarded as an outsider. That's my feeling of the situation.

Our respondents viewed the following as major strengths for cooperation: the sharing of workplaces with the *Norwegian Nature Inspectorate* and *the Norwegian Archipelago Service*, as well as proximity to the National Park Center and municipal hall. The proximity allows for close contact and frequent communication between the various actors responsible for key management issues at the National Park.

The municipality must also process various applications regarding upgrades to second homes, construction/expansion of piers, and motor transport in the National Park. In such cases, participants have established a practice where the National Park manager meets with the relevant staff in *Hvaler* municipality before the board processes the case. This

245

235

240

K. B. Stokke and J. V. Haukeland

practice assists in coordinating procedures and highlighting relevant issues. The municipal master plan for *Hvaler* points out the need for coordination in such cases, and it expresses a desire to align the municipal plan with the nature conservation agency's practices as much as possible (Hvaler Municipality 2011). However, contact between the municipality and the National Park manager/board has not been institutionalized as a formal forum, which is encouraged by the national environmental authority.

The interviews revealed that the National Park board believes its mission to be facilitating the conservation area for visitation and nature-based tourism activities. In this regard, the board perceives its role as a collaborative partner for those who want to use the area; in essence, facilitating outdoor recreation and tourist visitation are central issues. The interviewees noted other important roles, such as providing information about the Park and desired activities, as well as establishing limits for acceptable use within the framework of the regulation. At the same time, the politicians on the board have not actively taken the initiative to promote tourism in the National Park; nor has the National Park manager.

The head of the National Park Center appeared to be the strongest ambassador for park tourism. He pointed out that there has been a paradigm shift in the Norwegian nature conservation management regime in terms of the relationship between tourism and conservation. This shift has been an important starting point for the creation of the National Park in *Hvaler*:

I believe that the two dimensions, nature-based tourism experiences and conservation, represent somewhat of a paradigm shift in Norwegian nature management. This was particularly clear in our case, as the conservation and use were important preconditions for establishing a park in the first place. If we had only had conservation as our motive, we would hardly have gotten any marine national park at all.

The National Park Center leader was an important actor in the creation of the Interregcooperation with the *Kosterhavet National Park* in Sweden, where sustainable tourism was put on the agenda. As part of the Interreg-cooperation, 20 tourism businesses operating in conjunction with *Ytre Hvaler National Park* have received training in serving as hosts in a sustainable and attractive tourism industry. The training and labeling of enterprises with a connection to the National Park is also an explicit goal in *Hvaler's* municipal plan. Because he was also the head of the business affairs of *Hvaler* municipality, the head of the National Park Center had extensive contact with business actors in the municipality. The *Hvaler Business Forum* recently was established in order to strengthen the relationship between the municipality and local businesses. He also had contacts with other municipal departments, not least of which was the planning agency where he previously worked and actively contributed to revising the municipal plan.

The interviews revealed that the Interreg-cooperation with *Kosterhavet* has impacted how the managers relate to tourism and other uses of the Park, and that participants from the municipalities, county council and county governor have learned much from the cooperation. The interviewees underscored that *Ytre Hvaler National Park* differs greatly from other national parks in Norway due to its status as a coastal park. Thus, they pointed out that the generalizability of their experiences is limited. As such, the cooperation with and the knowledge gained from collaborating with the adjacent Swedish park has been of substantial value.

So far, there have been few conflicts linked to the board's decisions. However, there have been growing requests to organize concerts and other large events in the National

295

290

280

285

305

300

310

.....

Park, which is sometimes regarded as controversial. The chair of the National Park board pointed out one example where the local management model may have a different perspective based on their utilization of local knowledge. In one case, the board decided to approve a larger family event and concert in the Park, but the county governor appealed. Through dialogue between the applicant and the National Park manager, they agreed on a compromise where the actual event would be scaled down, a solution that both the board and the county governor could accept, resolving the conflict.

5.2. Municipal planning of the areas adjacent to the National Park

Hvaler municipality has several plans according to the PBA, which serves as a guideline for management outside the National Park. The central plan is the *Hvaler Municipal Master Plan 2011–2023*, which also includes sea areas (Hvaler Municipality 2011). The land use section of the municipal plan reflects strong conservation interests related to biodiversity, cultural heritage and landscape; these elements are not just related to the Park, but include larger parts of the municipality. The relatively new instrument includes 'zones requiring special consideration,' *(hensynssoner)*. Since 2008, the guidelines have been used actively to safeguard these concerns. However, the municipality has not established a separate buffer zone to the National Park, as allowed for by the PBA from 2008. Interviewees expressed this decision as a conscious choice, noting concerns that such a zone in practice could become an extension of Park borders.

The municipal master plan for *Hvaler* emphasizes the importance of nature- and culture-based tourism as well as the need to develop the municipality as an attractive tourist destination in connection with the National Park. One objective in the plan states:

The potential in Ytre Hvaler should be managed in a way that can trigger new prioritized initiatives within nature- and culture-based tourism (Municipal Master Plan for Hvaler 2011, 12).

An area has been set aside for hotels and various forms of tourism facilities close to the Park including facilities for mobile homes/campers, hotels with conference centers, cabin rentals, a water park, an aquarium, a playground, sailing clubs, and nature adventures. Participants noted that the National Park is easily accessible from this area. Nonetheless, in the planning process, there has been relatively little awareness of how the areas adjacent to the National Park should be used, except for allowing additional parking near gateways to the Park.

The interviewees indicated that there are differences in opinion regarding the development of tourism and conservation of the areas adjacent to the National Park. Whereas some believed that one must have particular regard for the natural value of the Park, others held the opinion that it is precisely these areas' proximity to the Park that provides excellent opportunities to develop the tourist industry. Opinions also differed regarding the role of the National Park's board in the municipality's processing of development applications and plans in the areas outside the park according to the PBA. Locally, we noted a widespread attitude that the board should stick to matters relating to the National Park only and not interfere in planning processes outside the park borders. The following quote from the National Park manager is illustrative:

We (the board) do not deal with the areas outside the Park at all (...). The conserved area is protected, but beyond that, it is *not protected. We should not interfere there*.

330

325

335

340



350

260

K. B. Stokke and J. V. Haukeland

The head of the National Park board is a strong proponent of such a view. However, the informant from the county governor asserted that the board should play a role in the processing of plans and applications concerning the areas outside the park. The legal basis for such an approach is the NDA \S 49, which discusses 'extraneous activities which could cause harm inside a protected area,' The county governor's environmental department is concerned about the development of areas adjacent to the National Park. It also has a strong formal role in municipal planning, with the right to submit objections to plans that may conflict with national guidelines.

So far, no specific requests have arisen for extensive tourism infrastructure development in the areas adjacent to the National Park, but several informants expect this situation in the future. While some expressed fear of increased development pressure outside the Park, the leading local politicians considered it to be a positive development. The interviews nonetheless show that nature conservation interests are strong in *Hvaler*, even beyond the National Park's borders, which is also reflected in the municipal master plan.

6. Discussion: the importance of networking, learning and local management

The interviews provide a basis for asserting that the board has so far managed to solve the coordination challenges between nature conservation and tourism development both within and outside the National Park boundaries, though there have been some challenges associated with events inside the Park. In addition, there are quite divergent views on tourism infrastructure versus nature conservation in the areas adjacent to the Park. So far, few conflicts have arisen from the decisions taken by the National Park's board, and the importance of frequent dialogue with other actors has been emphasized as important in order to achieve coordination, not least with *Hvaler* municipality, which has the primary responsibility for land use planning outside the Park.

Key conditions for coordinated management are local networks and the willingness and ability to learn from each other. The theory of bridging networks highlights the importance of key individuals who can serve as links between actors who have little in common (Rydin and Falleth 2006). In this context, these diverse actors are traditionally those who promote nature conservation versus those who represent the tourism industry. According to Haukeland (2011), local tourism operators have had minimal influence on the management of national parks in Norway. In this case study, we see that the head of the National Park Center, in his combined role as business manager of Hvaler municipality, has been a particularly important bridge-builder between the tourism operators, municipality and nature conservation management. As part of the Interregproject, he was responsible for training the tourism operators, which enabled them to act as hosts for the National Park. So far, however, there has been no direct contact between local and regional tourism actors operating in the Park and the National Park's board. This finding aligns with a recent study of other protected area boards in Norway, a study indicating limited stakeholder involvement (Hovik and Hongslo 2016). In order to encourage wider participation while balancing nature protection and tourism development, co-management models (Zachrisson 2009; Plummer and Fennell 2009) may hold more potential than decentralization of management responsibility alone.

The National Park manager has a particularly important role in the decentralized management system, and this individual is dependent on having local legitimacy, amongst politicians on the board, and with the county governor. It appears that she has managed to accomplish this balancing act so far. The manager has close contact with

370

375

380

385



395



400

405

420

42.5

430

435

440

445

450

Journal of Environmental Planning and Management

other actors responsible for the National Park and adjacent areas, such as the leader of the National Park Center, as well as employees of the *Norwegian Archipelago Service*, the *Norwegian Nature Inspectorate*, and *Hvaler* municipality. Through these connections, she serves as an important bridge-builder between different actors and seems to have built a great deal of trust among different actors. This finding, however, contrasts with another recent study of national parks in Norwegian mountain areas. The previous study showed weak contacts between the board/manager and the concerned municipalities (Skjeggedal, Overvåg, and Riseth 2016).

The fact that all of these actors are located close to each other has made it easier to collaborate without an urgent need to institutionalize the networks and cooperation. Recently in Norway, clusters of professionals connected to the national parks have been established in order to avoid further fragmentation in nature management. These networks seem to have been necessary to strike a balance between tourism development and nature protection in *Hvaler*, especially through regular informal meetings to achieve integrated management between the National Park and land use planning for the adjacent areas. A high level of trust among the various actors has been crucial in achieving fruitful cooperation; thus, it represents a key aspect of good governance for protected areas (Graham, Amos, and Plumtre 2003; McCool 2009). The National Park manager's close communication in a face-to-face context with other actors seems to contribute to a high level of trust among the different actors.

Close cooperation has also made it possible for actors to learn from each other. The National Park manager has had a particularly important role in spreading knowledge about the biological values in the Park, not least in terms of training the politicians represented on the board. When it comes to dealing with tourism and visitors to the National Park, the interviewees valued the collaboration with *Kosterhavet National Park* in Sweden, because Sweden has put more resources into promoting *Kosterhavet National Park* as a tourist destination. We therefore assume that both conservation and tourism interests have achieved greater (mutual) learning and understanding. The National Park manager has held a particular responsibility for sharing knowledge about nature conservation values, while the leader of the National Park Center has been a key driver of increased understanding of tourism in the Park and its adjacent areas.

Our interpretation of the interviews suggests that there has been a certain degree of 'second-loop' learning. According to Daniels and Walker (2001), this type of learning entails the participants responsible for protection and tourism gaining greater understanding and acceptance of each other's values and perspectives. However, it does not appear that 'third-loop' learning has been achieved, which relates to changes in the value systems. In nature conservation management, the principal attitude that human activity is a threat to conservation values seems to remain unchanged. The board for *Ytre Hvaler National Park* has so far focused mainly on nature conservation values, and only marginally on tourism development. No visitor strategies or spatial zoning for differentiated Park use have been developed. Though the management plan draft includes some guidelines, it is not very specific on this issue. In addition, diverging opinions regarding what should be allowed in terms of tourist infrastructure and development in the areas adjacent to the Park suggest limited learning and common understanding among the key actors. Thus, the current situation is not in accordance with 'third loop' learning as Daniels and Walker (2001) define it.

The decentralization of authority to the inter-municipal board appears to have contributed to increase the local ownership of *Ytre Hvaler National Park*. The representative of *Hvaler* municipality expressed that the protection regulation is unduly

455

K. B. Stokke and J. V. Haukeland

rigid and strict in several ways, but simultaneously expressed that the board seems to be able to find 'sensible' and locally acceptable and adaptable solutions. This goal is achieved by taking local knowledge into account, which is emphasized in the literature on adaptive co-management (Berkes, Armitage, and Doubleday 2007; Armitage, Marschke, and Plummer 2008). The interviewees also noted that it was helpful to have a National Park manager from *Hvaler*, as someone familiar with the local conditions.

There exist different opinions about whether the board should express any opinion on tourism development and infrastructure in the areas adjacent to the Park; locally, there seems to be a perception that the board should not involve itself with municipal planning processes for the adjacent areas. This attitude contributes to a lower degree of coordination for protection versus tourism interests within and outside the protected area. These divergent views relate to two contrasting paradigms: the planning paradigm is characterized by changing land use within a political rationality, while the environmental protection paradigm is characterized by controlling land use within an administrative rationality (Kleven and Emmelin 1999; Lundmark and Stjernström 2009). The decentralization of authority at the National Park has yet to fully bridge these two different paradigms.

7. Conclusion and recommendations

Based on our research question, we conclude that the inter-municipal Board of Ytre Hvaler National Park and Hvaler municipality have been able to coordinate nature conservation values and tourism development inside and outside the protected border thus far. Important conditions for achieving this goal are local networks and social capacities among key individuals. The National Park manager has been essential in emphasizing nature conservation values to local politicians on the board and other actors while also being open to tourism perspectives within the framework of the protection regulation. The head of the National Park Center has also been key, promoting tourism development in and adjacent to the Park. His employment in the Hvaler municipality ensured coordination with the municipal land use planning and business strategies. Informal meetings and frequent contact between the key individuals related to the management of the National Park and the municipality have also been important, and the National Park manager and the head of the National Park Center have served as bridgebuilders (Rydin and Falleth 2006). The local management model for protected areas and the key actors' location in Skjærhalden in line with the national cluster strategy have supported coordinated management due to proximity and frequent contact, both of which lead to a high level of trust as a result.

Despite the relatively coordinated management of *Ytre Hvaler National Park* and the adjacent areas, there will probably be significant challenges in the future as a result of higher pressure on the area. The importance of key actors has been emphasized, but at the same time, this generates a vulnerability depending on the actual individuals being seated in formal positions. There are also important informal networks, such as the meetings between the National Park manager and the municipal planners. Institutionalization of these networks will make the management more robust and resistant to changes, such as the replacement of key actors, such as the National Park Center. This latter individual has now retired, illustrating the vulnerability of a tiny management system that relies on the personal abilities of significant actors. Institutionalization of informal networks is in line with McCool (2009), who emphasizes that trust has to include organizational dimensions in tourism planning in protected areas.

465

470

475

480



490

495

The divergent opinions of the areas adjacent to the Park seem to require special awareness in the future. Future development projects related to tourism are expected to come in these areas, requiring coordinated municipal planning. A proactive planning approach should aim to meet these pressures coming in the form of applications and plans for tourism projects. We also consider it important to establish a greater level of common understanding regarding the role of the National Park's board in municipal planning processes.

We have found few studies that explicitly focus on the relationship between national park management and land use planning for adjacent areas. Based on our own study, however, we can state that a broader planning perspective across separate jurisdictions is necessary. This perspective is essential for achieving an integrative approach to protected areas while fulfilling the objectives of comprehensive conservation in line with Mose *et al.* (2007) and Hammer *et al.* (2016). Institutionalized local networks and competent key individuals are crucial preconditions for balancing protection and tourism development inside and outside national park borders.

Acknowledgements

This study was funded by the Research Council of Norway through the project 208048/ I10 (Prospects for Managing Tourism Development in Protected Areas in a Period of Transition [PROTOUR]), under the programme NA TUR OG NAERING, and the ongoing project 255772/ELI "Integrated Coastal Zone Planning and Management – Legal and Structural Challenges (PLANCOAST)" under the common program Challenges in the Coastal Zone. An earlier version of the paper has been presented at the PlanNord conference in Reykjavik in 17–21 August 2013. We thank the participants of the conference for valuable comments, which helped to improve the paper. We also want to thank Randi Syversen for transcribing the audiotaped interviews.

Q5 Disclosure statement

No potential conflict of interest was reported by the authors.

Funding

Q6 Norges Forskningsråd; Research Council of Norway.

Q7 References

- Armitage, D., R. Marschke, and R. Plummer. 2008. "Adaptive Co-Management and the Paradox of Learning." *Global Environmental Change* 18 (1): 86–98.
- Balmford, A., J. M. H. Green, M. Anderson, J. Beresford, C. Huang, R. Naidoo, M. Walpole, and A. Manica. 2015. "Walk on the Wild Side: Estimating the Global Magnitude of Visits to Protected Areas." *PLOS Biology* 13 (2). doi:10.1371/journal.pbio.1002074.
- Berkes, F., D. Armitage, and N. Doubleday. 2007. "Synthesis: Adapting, innovating, evolving." In Adaptive Co-Management: Collaboration, Learning, and Multi-Level Governance, edited by D. Armitage, et al., 208–237. Vancouver: UBC Press.
- Daniels, S. E., and G. B. Walker. 2001. Working Through Environmental Conflicts: The Collaborative Learning Approach. Westport: Praeger.
- Eagles, P. F. J., and S. T. McCool. 2001. Tourism in National Parks and Protected Areas. Planning and Management. Oxfordshire: CABI.
- Falleth, E., and S. Hovik. 2009. "Local Government and Nature Conservation in Norway: Decentralization as a Strategy in Environmental Policy." *Local Environment* 14 (3): 221–231.

Graham, J., B. Amos, and T. Plumtre. 2003. "Governance Principles for Protected Areas in the 21st Century." Paper prepared for the Fifth World Parks Congress. Durban.

530

52.5

510

515

520

Q3

Q4

540

545

Q8

09

535

560

565

570

575

580

585

590

595

60/

605

	14 K	B. Stokke and J. V. Haukeland	
		th of Weak Ties." American Journal of	of Sociology 78 (6): 1360–
	Perspectives on Protected Area Hammer, T. I. Mose, D. Siegrist, a <i>in Europe Challenging Region</i> Haukeland, J. V., B. Grue, and K. Nature Orientation and Quest	D. Siegrist, and N. Weixlbaumer. 2 s in Europe." <i>Eco-Mont</i> 4 (1): 5–12. nd N. Weixlbaumer. 2016. <i>Parks of th</i> al and Global Change. München: Oeko Veisten. 2010. "Turning National Park for Facilities." <i>Scandinavian Journal o</i>	e Future. Protected Areas om. s into Tourist Attractions:
	Norway." Journal of Sustainab	 Stakeholder's Perceptions of National <i>Ie Tourism</i> 19 (2): 133–153. Daugstad, K. B. Stokke, and O. I. V. 	
Q <u>1</u> 1	nature mangers' attitudes towa Paper at the 7 th International	rds nature-based tourism in national p Conference on Monitoring and Ma eas 20-23th August, 2014, Tallinn.	arks – a survey analysis."
V	Hovik, S., and E. Hongslo. 2016. "	Balancing Local Interests and National ase of Local Management Boards and Management 60 (4).	
Q12	09640568.2016.1176556	muneplan for Hvaler kommune 2011	2022" (Master Blan for
Q13	Hvaler municipality 2011–202. Illsley, D., and T. Richardson. 200 the Allocation of Planning Pow	3). Approved by Hvaler municipal Cou 4. "New National Parks for Scotland: vers in the Cairgorms." <i>Journal of En</i>	Incil April 7 th 2011. Coalition in Conflict Over
		A Paradigm of Environmental Bureau e Norwegian Environmental Adminis al Research (Plus serie 5).	
		Forskningsintervju [The Qualitative R	esearch Interview]. Oslo:
Q14	Lindberg, K. 2001. "Protected Are Utmark, 1-2001.	a Management in Norway – An "Outs	
	Development? National Am	. 2009. "Environmental Protection: An bitions versus Local Realities in <i>tality and Tourism</i> 9 (4): 387–405.	
Q15	Lundberg, A. K., E. Hongslo, S. I Forvaltningsmodellen for Vern model for protected areas? A re	Hovik, and I. Bay-Larsen. 2013. "Hva eområder? En Forskningsstatus. [Wha esearch status]." Tidsskriftet Utmark, 1 Partnerships for Protected Area Touris	t happens in the new local -2013.
	Change and Messiness." Journ	al of Sustainable Tourism 17 (2): 133– s and Regional Development in Europ	148.
Q16	NHD. 2012. "Destinasjon Norge. National strategy for the touris Overvag, K., T. Skjeggedal, and C and the Persistence of Local	Nasjonal strategi for reiselivsnæring tindustry)." Oslo: Nærings- og handels . Sandstøm. 2016. "Management of M National Conflicts." <i>Journal of Env</i>	sdepartementet. Iountain Areas in Norway
	Management 59 (7): 1186–120 Puhakka, R., and J. Saarinen. 2013	4. . "New Role of Tourism in National I	Park Planning in Finland."
	Prospects for Adaptive Co-Man	nning 22 (4): 411–434. 2009. "Managing Protected Areas nagement." Journal of Sustainable Tou Networks and Institutions in Natura	rism 17 (9): 149–168.
Q 1 7	Schmitter, P. C. 2002. "Participation It will Achieve Sustainable and	on in Governance Arrangements. Is Th d Innovative Policies in Multilevel C <i>cietal Implications</i> , edited by J. R. C	Context?" In Participatory
V <u>A</u> /	Skeie, R. 2012. Ytre Hvaler nasjon	alpark og randområdene. Utarbeidels ved anvendelse av landskapsressursand	

National Park and the adjacent areas. Development of a strategic plan for sustainable tourism in vulnerable coastal landscape through landscape resource analysis and GIS]. Master thesis, The Norwegian University of Life Sciences.

Statistics Norway. 2012. "Vernede Områder (Protected Areas)." http://www.ssb.no/natur-og-miljo/ statistikker/arealvern

Skjeggedal, T., K. Overvåg, and J. Å. Riseth. 2016. "Land-Use Planning in Norwegian Mountain Areas: Local Development of Nature Protection?" *European Planning Studies* 24 (2): 344–363.
Yin, R. K. 2003. *Case Study Research. Design and Methods*. 3rd ed. Thousand Oaks.

Zachrisson, A. 2009. "Commons Protected For or From the People. Co-Management in the Swedish Mountain Region?" PhD thesis, Umea University.

615

Q18

019